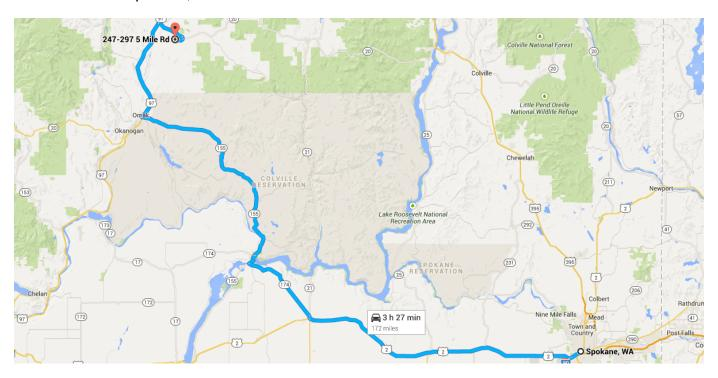


Drive 172 miles, 3 h 22 min

Directions from Spokane, WA to 247-297 5 Mile Rd



o Spokane, WA

Get on I-90 W from N Monroe St

1. Head west on W Main Ave toward W
Spokane Falls Blvd

98 ft

2. Turn left at the 1st cross street onto N
Monroe St

0.4 mi

3. Slight right onto Fwy Ave N

0.1 mi

4. Slight left toward I-90 W

233 ft

5. Take the ramp onto I-90 W

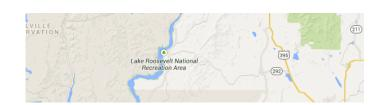
0.2 mi

N Ash St	Walnut St	ollege Ave	e St	Canada Island 15 N Washington 15 N
Herbert M. Hamblen Conservation Area		Summit PkWY	Lower Falls	Riverfront Park
	ater Ave		River Park Square 💩	
Peaceful Valley	W Main Ave		O Spokane,	WA W Main Ave
ww	ilson Ave		W Rivers	ide Ave
erside Ave	iison Ave		- W Spra	ague Ave
W 1st Ave		S Ma	W 1 st Ave	Spokane
W Pacific Ave	S Cedar S	S Madison St S Jefferson St S Adams St	Post S	S Washington St. S Howard St. S Wall St
W 3rd Ave	TS.		Lincoln St	gton St
W 4th Ave	W 4th Ave	UIS Flwy 395	280A	280B
W.5th Ave	S-Wa	W 5th Ave		N 5th Ave Stevens St
W 5th Ave	S Walnut St	W 6th Ave	S.Monroe Si	
W 7th Ave	S Cec	W 7th Ave		V 7th Ave
SO ON W 8th Ave	Cedar St	W 8th Ave	ug S	Edwidge Woldson Park W. Cliff Dr.

Follow US-2 W/U.S. Rte 2 W to WA-21 N in Lincoln County

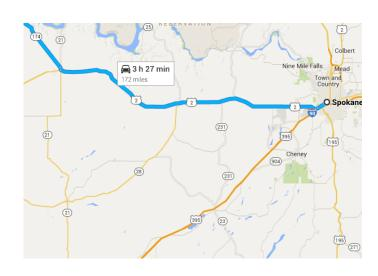
_ 64.5 mi / 1 h 10 min

Map data ©2015 Google



1 of 3 4/10/2015 4:32 PM

*	6.	Merge onto I-90 W	- 2.0 mi
r	7.	Take exit 277 for US-2 W toward Dave	nport
1	8.	Continue onto US-2 W/U.S. Rte 2 W	0.6 mi 61.9 mi



Follow WA-174 W and WA-155 N to US-97 N/WA-20 E in Omak

74.0 mi / 1 h 26 min

Turn right onto WA-21 N (signs for WA-174/Republic Grand Coulee Dam) 0.6 mi 10. Continue straight onto WA-174 W 19.1 mi 11. Turn right onto WA-155 N/Midway Ave

🕕 Continue to follow WA-155 N

2.6 mi 12. Turn right onto Grand Coulee Bridge

0.2 mi

13. Turn left onto WA-155 N/River Dr Continue to follow WA-155 N

51.2 mi

14. Turn left onto Dayton St 0.3 mi

Turn left onto US-97 N/WA-20 E (signs for Tonasket/Oroville)

23.5 mi / 25 min

Continue on WA-20 E. Drive to 5 Mile Rd

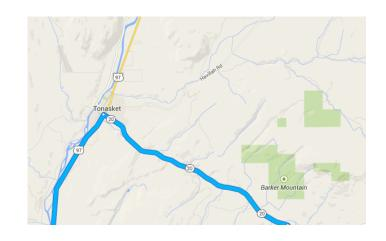
9.2 mi / 19 min

16. Turn right onto WA-20 E/6th St E Continue to follow WA-20 E

6.2 mi

17. Turn right onto Talkire Lake Rd 0.5 mi

(172) (172)



4/10/2015 4:32 PM

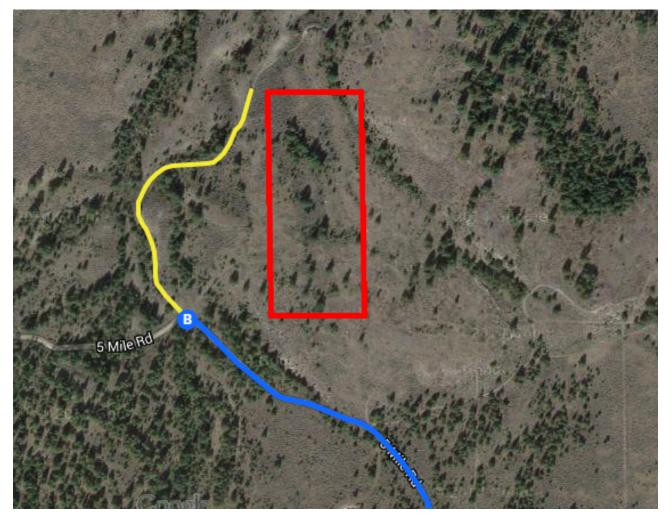
Turn right onto N Slope Rd
 1.2 mi
 N Slope Rd turns slightly left and becomes
 5 Mile Rd
 Destination will be on the right
 1.3 mi



247-297 5 Mile Rd

Tonasket, WA 98855

These directions are for planning purposes only. You may find that construction projects, traffic, weather, or other events may cause conditions to differ from the map results, and you should plan your route accordingly. You must obey all signs or notices regarding your route.



Continued Directions

Unfortunately Google Maps doesn't recognize some of the roads in the area. The yellow line represents continued directions from the Google Maps ending point to the outline of your property a distance of 0.26 of a mile. At the end of the Google earth directions continue slight right onto the dirt road. Follow the dirt road for 0.26 of a mile. NW corner of property on right.

3 of 3 4/10/2015 4:32 PM