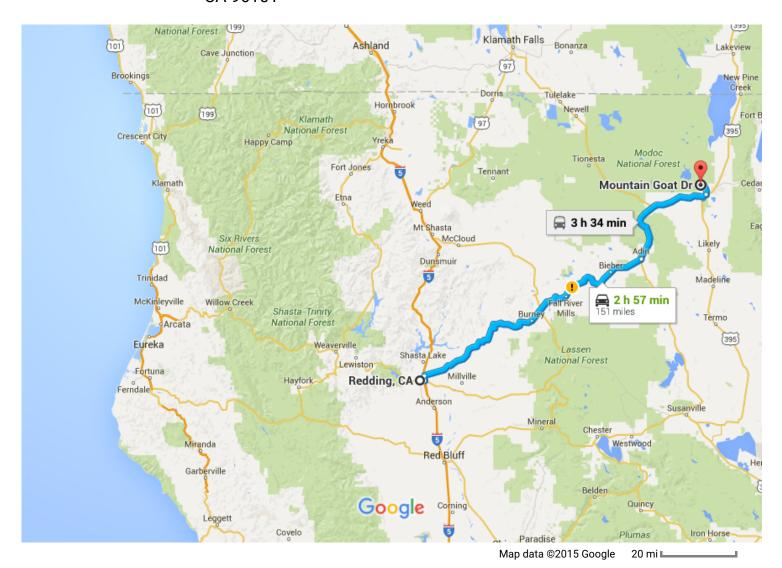


## Redding, CA to Mountain Goat Dr, Alturas, Drive 151 miles, 2 h 57 min CA 96101



1.9 mi

### Redding, CA

#### Follow CA-299 E to Pencil Rd in Modoc County

1. Head south on Market St toward Shasta
St

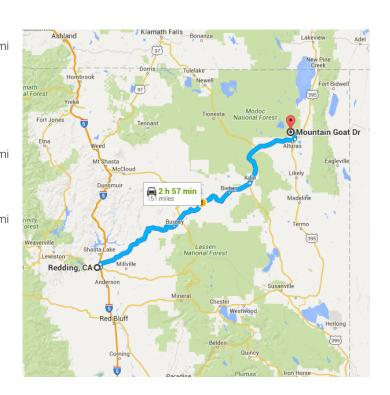
443 ft

1. Market St turns left and becomes CA-44
E/Tehama St (signs for I-5)
Continue to follow CA-44 E

1.7 mi

3. Slight right to merge onto I-5 N toward
Weed/Portland

7	4.	Take exit 680 for CA-299/Lake Blvd	– 02 m
7	5.	Keep right at the fork, follow signs for Burney/Alturas/California 299 E and merge onto CA-299 E/Lake Blvd E  Continue to follow CA-299 E	or 
ን	6.	Slight left onto CA-139 N/CA-299 E  1 Continue to follow CA-299 E	41.7 m



# Continue on Pencil Rd. Drive to Mountain Goat Dr

7. Turn left onto Pencil Rd

3.6 mi

8. Turn left onto Steelhead Ln

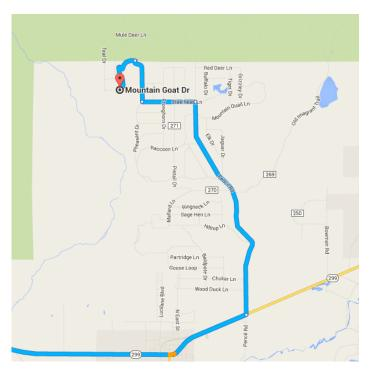
0.8 mi

9. Turn right onto Pheasant Dr

10. Turn left onto Mountain Goat Dr

Destination will be on the left

0.7 mi



### Mountain Goat Dr

Alturas, CA 96101

These directions are for planning purposes only. You may find that construction projects, traffic, weather, or other events may cause conditions to differ from the map results, and you should plan your route accordingly. You must obey all signs or notices regarding your route.

Live traffic Fast Slow

