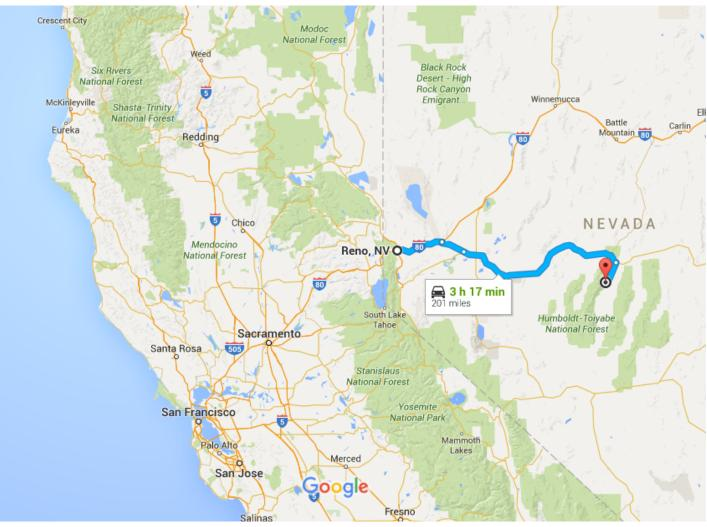
Google Maps

Reno, NV to National Forest Development Drive 201 miles, 3 h 17 min Road 012, Austin, NV 89310



Map data ©2015 Google 50 mi 🛚

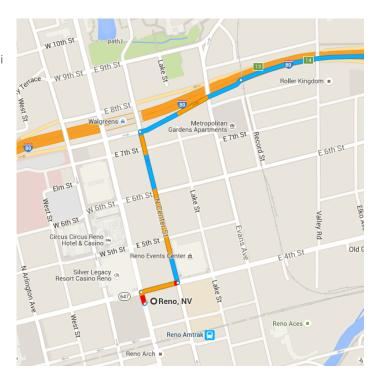
Reno, NV

Get on I-80 E from N Center St

3 min (0.6 mi) t 1. Head north on Old U.S. 395 N/N Virginia St toward E 4th St 128 ft 2. Turn right at the 1st cross street onto E 4th St 394 ft 3. Turn left at the 1st cross street onto N Center St 0.3 mi

Use the right 2 lanes to turn right to merge onto I-80 E

— 0.2 mi



Gerlach Empire Mounta 80 Unionville Vernon (95) rnle Stillwate NVO National Fores Development Road 012 Bay A 3 h 17 min 201 miles Carson City h Lake reringto Schurz Minder Gabbs 395 Humboldt-Toiyab National Forest Carvers Round Mountain Manhattan thorne (95) Luning Bridgeport Bodie

Take US-50 E to NV-376 S in Lander County

| | | 2 h 56 min (184 mi) |
|---|----|---|
| X | 5. | Merge onto I-80 E |
| | | 34.5 mi |
| | | |
| r | 6. | Take exit 48 toward US-95 Alt/US-50 Alt/E |
| | | Fernley |
| | | 0 E mi |
| | _ | 0.5 mi |
| | 7. | Turn right onto I-80BUS W/US-95 ALT |
| | | (signs for Fernley/Fallon/NAS Fallon) |
| | | |
| - | | 0.8 mi |
| Ģ | 8. | At the traffic circle, take the 3rd exit onto |
| | | US-50 ALT E/E Main St |
| | | Continue to follow US-50 ALT E |
| | | U COntinue to follow 03 30 AET E |
| | | |
| 1 | 9. | Continue onto US-50 E |
| - | | |
| | | 131 mi |

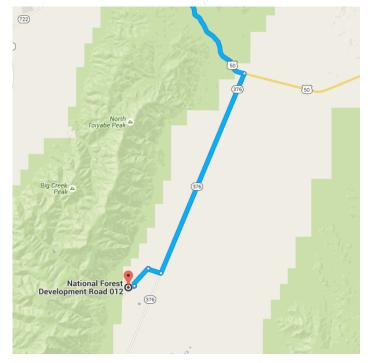
Continue on NV-376 S. Drive to Kingston Canyon Rd/NF-012



 1.5 mi
13. Turn right onto Kingston Canyon Rd/NF-012
13. Destination will be on the right

12. Turn left onto Toiyabe Rd

```
0.4 mi
```



National Forest Development Road 012

Austin, NV 89310

4

