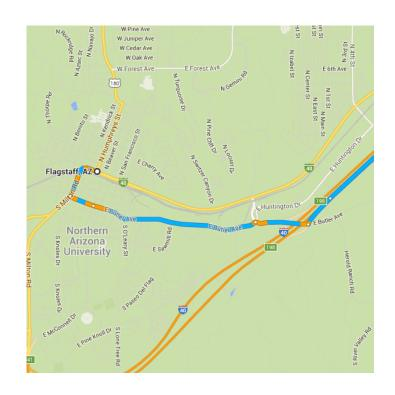


Imagery ©2016 Landsat, Map data ©2016 Google 10 mi ■

Flagstaff, AZ

Get on I-40 E from W Butler Ave



Follow I-40 E to Navajo Blvd in Holbrook. Take exit 286 from I-40 E

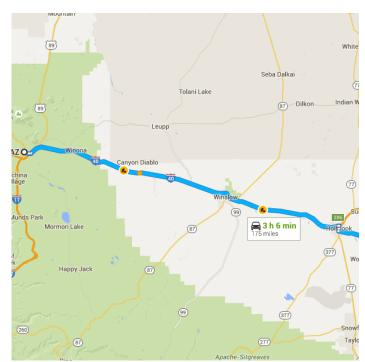
1 h 14 min (88.0 mi)

★ 6. Merge onto I-40 E

87.6 mi

7. Take exit 286 for I-40/Navajo Blvd

0.4 mi

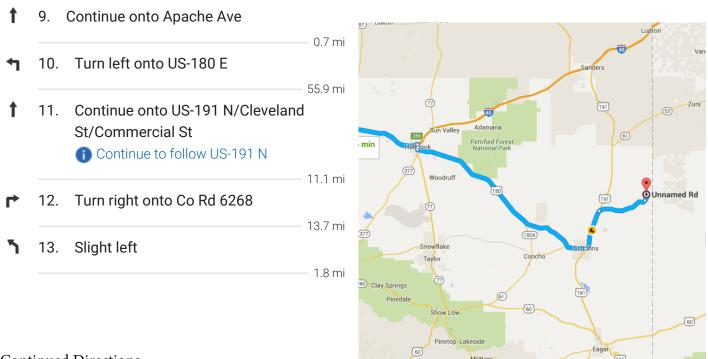


Take US-180 E to your destination in Apache County

- 1 h 47 min (83.9 mi)

8. Turn right onto Navajo Blvd (signs for US-66)

0.8 mi



Continued Directions

At the end of the Google Earth directions turn left on the dirt road and continue for 0.34 of a mile. NE corner of property on left.

Unnamed Rd

St Johns, AZ 85936

