

Gainesville, FL to 14679 SW 23rd Pl, Ocala, FL Drive 42.6 miles, 54 min Google Maps 34481

> Map data ©2016 Google, INEGI 5 mi 🛯

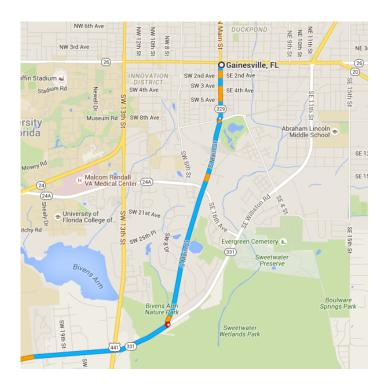
# Gainesville, FL

#### Follow S Main St to SW Williston Rd

5 min (2.4 mi) t 1. Head south on S Main St toward SW 1 Ave/SW 1st Ave 0.5 mi Q

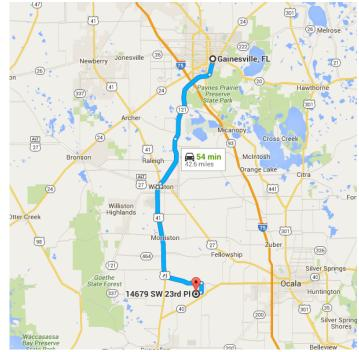
2. At the traffic circle, take the 3rd exit and stay on S Main St

1.9 mi



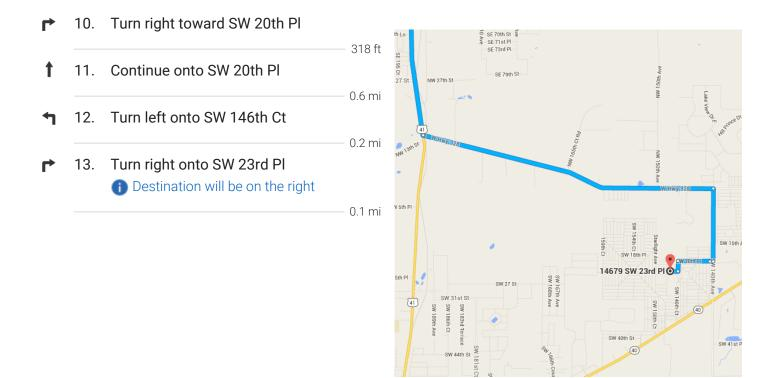
### Follow SW Williston Rd, FL-121 S and US-41 S to W Hwy 328 in Marion County





# Continue on W Hwy 328. Take SW 140th Ave to SW 23rd PI

10 min (7.6 mi) ■ 8. Turn left onto W Hwy 328 ■ 5.3 mi ■ 9. Turn right onto SW 140th Ave ■ 1.3 mi



# 14679 SW 23rd Pl

Ocala, FL 34481

These directions are for planning purposes only. You may find that construction projects, traffic, weather, or other events may cause conditions to differ from the map results, and you should plan your route accordingly. You must obey all signs or notices regarding your route.

### Google Maps