

Gainesville, FL to 8141 NE 306th Ct, Fort

Map data ©2016 Google, INEGI 10 mi

Drive 62.7 miles, 1 h 9 min

Gainesville, FL

1. Head north on S Main St toward NE t State Rd 24/E University Ave

9 s (118 ft)

W SS NW 3rd Ave	NW 3rd Ave	NE 3rd Ave
NW 2nd Ave	NW 2nd Ave	NE 2nd Ave
Wells F NW 1st Ave NW 2st Ave NW 2nd St St S	$\rightarrow \rightarrow$	venue Service R Z NE 1st Ave st Man St St
W University Ave		
SW 3rd St		O Gainesville, FL SE SE 1 st Ave
High Dive Ba	& Venue	Hampton Inn & Suites Gainesville Downtown Harry's Seafood Bar & Grille
	SW 2nd Ave	SE 2nd Ave
The Jones	RETI	Preserve Dd
		SE 2 Pl



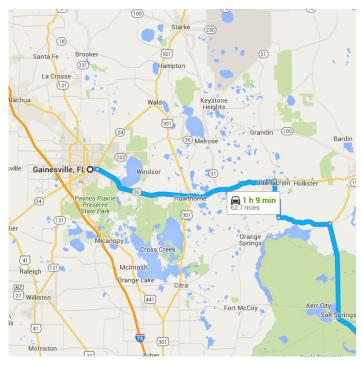
33 min (28.3 mi)

 Turn right at the 1st cross street onto NE State Rd 24/E University Ave
 Continue to follow E University Ave

1.1 mi

 3. Use the right 2 lanes to turn slightly right onto FL-20 E/SE Hawthorne Rd
 i) Continue to follow FL-20 E

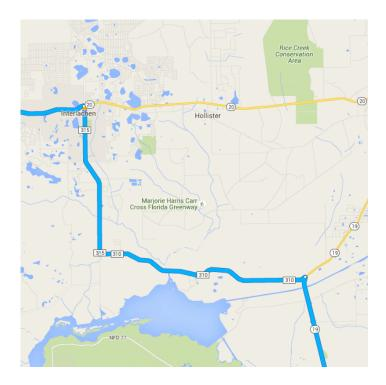
27.3 mi

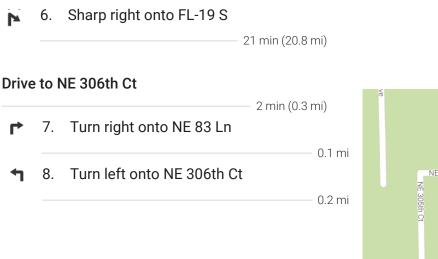


Take Co Rd 310 to FL-19 S

 14 min (13.2 mi)

 Turn right onto County Rd 315 S
 5.5 mi
 Turn left onto Co Rd 310
 7.7 mi







8141 NE 306th Ct

Fort McCoy, FL 32134

projects, traffic, weather, or other events may cause conditions to differ from the map results, and you should plan your route accordingly. You must obey all signs or notices regarding your route.

Google Maps

