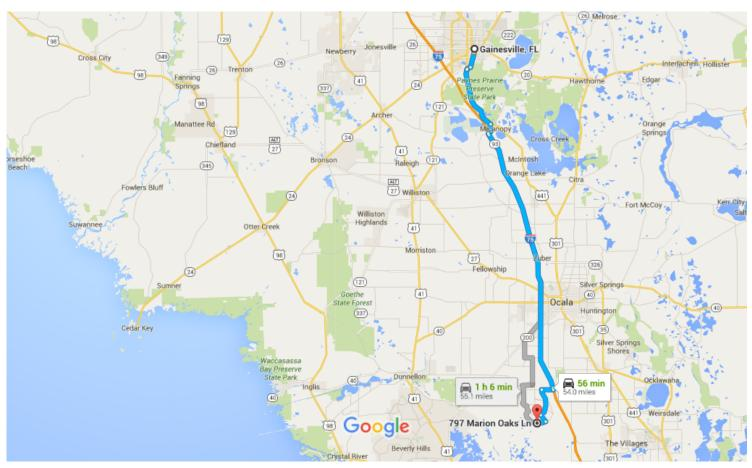


## Gainesville, FL to 797 Marion Oaks Ln, Ocala, Drive 54.0 miles, 56 min FL 34473

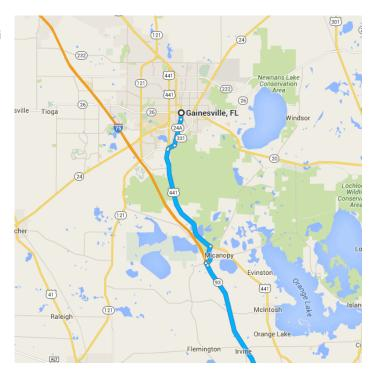


#### Map data ©2016 Google, INEGI 5 mi

### Gainesville, FL

#### Get on I-75 S from S Main St and US-441 S

		17 min (12.6	——————————————————————————————————————	
1	1.	Head south on S Main St toward SW 1 Ave/SW 1st Ave		
<b>Q</b>	2.		- 0.5 mi and	
		stay on S Main St	– 1.9 mi	
<b>L</b> →	3.	Turn right onto FL-331 S/SW Williston Rd		
4	4.	Turn left toward US-441 S	0.51111	
ኻ	5.	Slight left onto US-441 S	— 0.1 mi	
<b>I</b>	6.	Turn right onto Co Rd 234	- 8.0 mi	
			- 1.4 mi	



# Follow I-75 S to SW County Hwy 484 in Marion County. Take exit 341 from I-75 S

28 min (34.1 mi)

\*

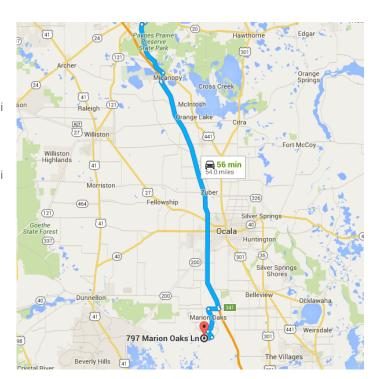
8. Merge onto I-75 S

33.9 mi

~

9. Take exit 341 for Marion County 484 toward Belleview/Dunnellon

0.2 mi



#### Take Marion Oaks Blvd to Marion Oaks Ln

12 min (7.2 mi)

4

10. Turn right onto SW County Hwy 484 (signs for Dunnellon)

1.5 mi

4

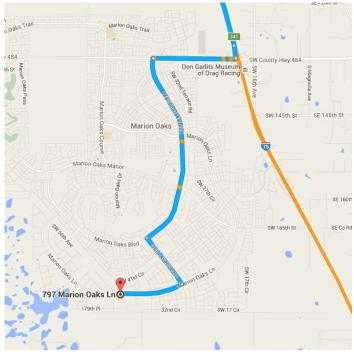
11. Turn left onto Marion Oaks Blvd

3.6 mi

- 12. Turn left onto 36th Avenue Rd
  - Turn right onto Marion Oaks Ln
    Destination will be on the left

— 1.1 mi

1.0 mi



### 797 Marion Oaks Ln

Ocala, FL 34473

