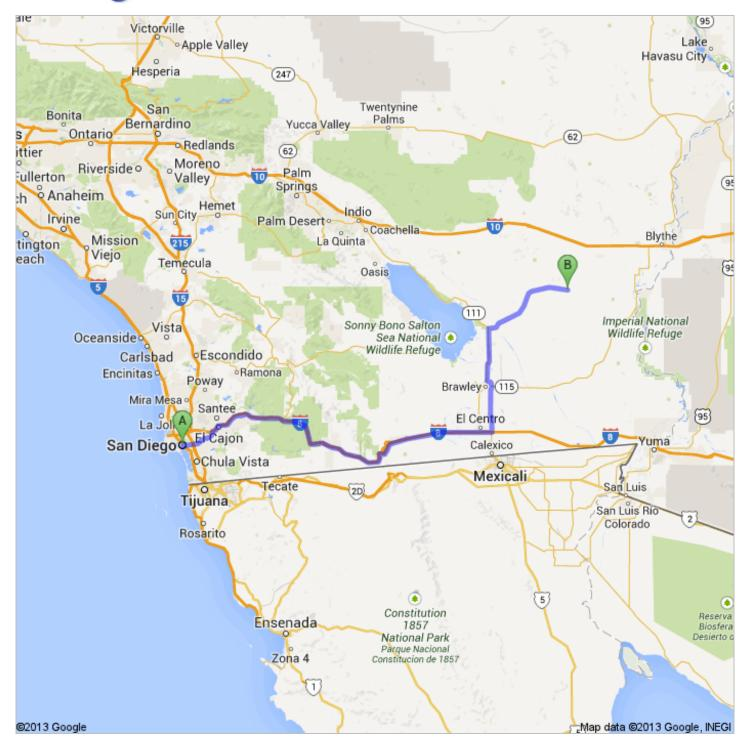
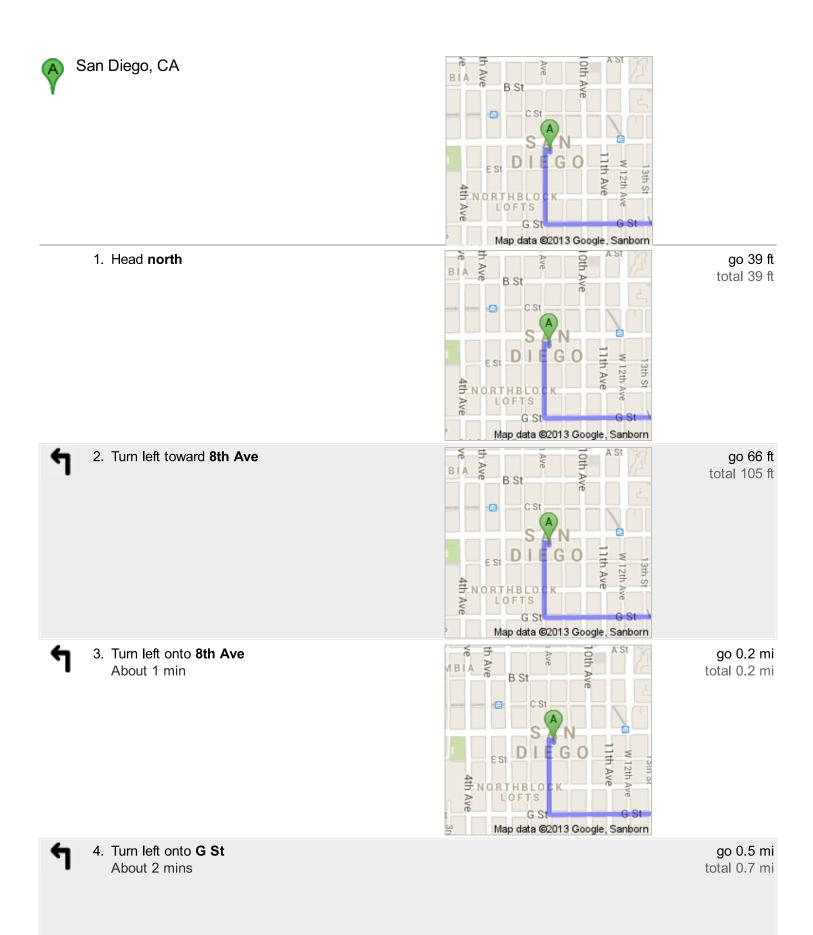
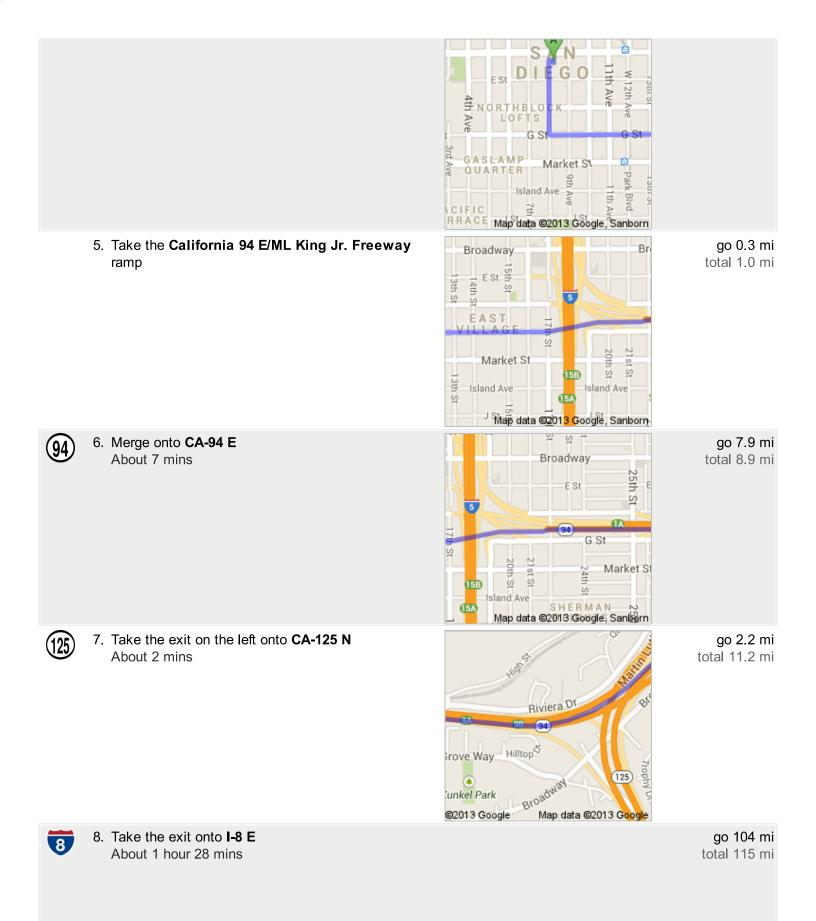
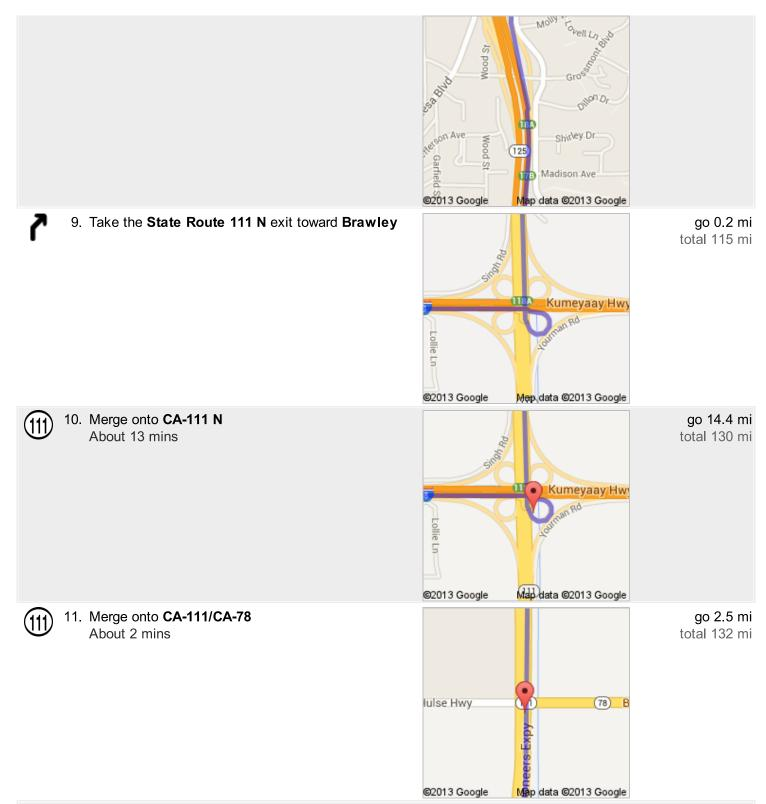
Directions to Butterfield Trail/The Bradshaw Trail 181 mi – about 4 hours 12 mins



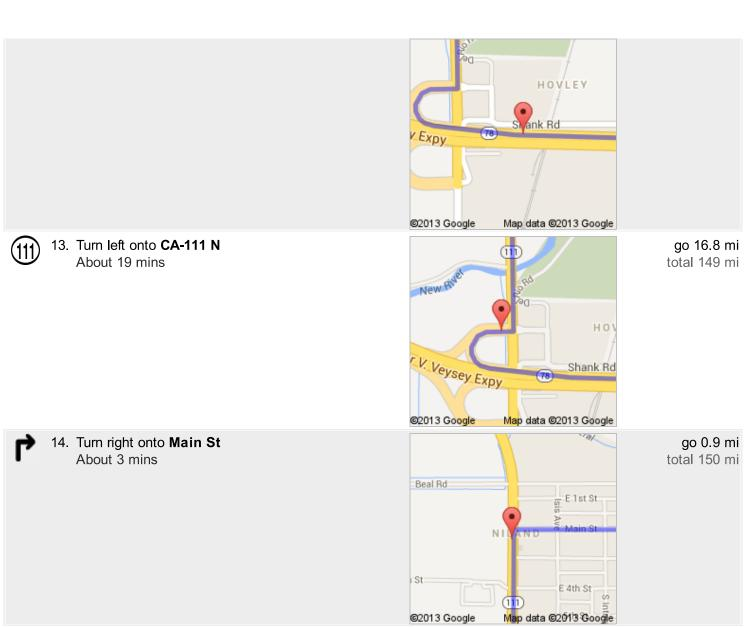






12. Take the California 111 N exit toward Old Highway 111

go 0.4 mi total 133 mi



15. Continue onto **Beal Rd**About 7 mins



go 3.1 mi total 153 mi



 Turn left onto Coachella Canal Rd About 56 secs go 0.2 mi total 154 mi



B

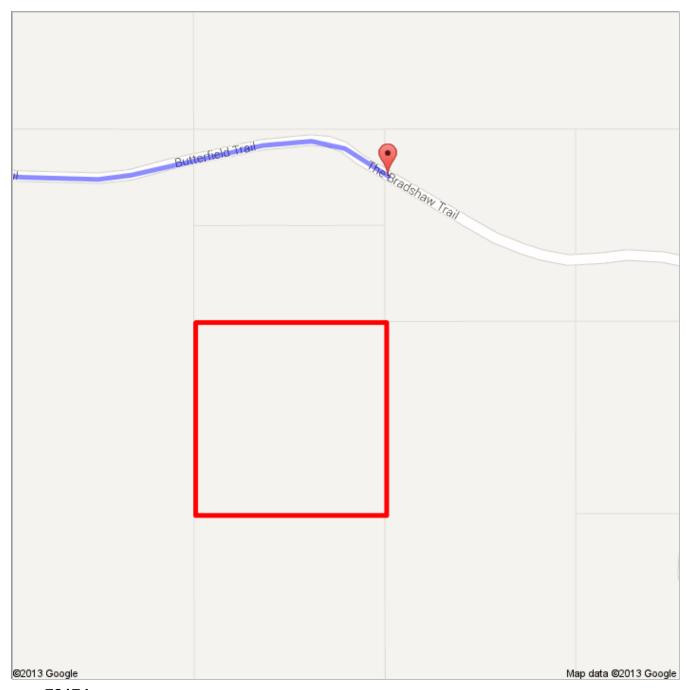
Butterfield Trail/The Bradshaw Trail



These directions are for planning purposes only. You may find that construction projects, traffic, we ather, or other events may cause conditions to differ from the map results, and you should plan your route accordingly. You must obey all signs or notices regarding your route. Map data ©2013 Google, INEGI

Directions weren't right? Please find your route on maps.google.com and click "Report a problem" at the bottom left.





7817.kmz

Public · 0 views Created on Aug 28 · By Bryson · Updated < 1 minute ago



From: San Diego, CA

Priving directions to 33.41113, -115.09535

To: 33.41113, -115.09535





7817.kmz

Public · 0 views Created on Aug 28 · By Bryson · Updated 3 days ago

7817

From: San Diego, CA

Driving directions to 33.41113, -115.09535

To: 33.41113, -115.09535



Continued Directions
Unfortunately Google Maps doesn't recognize some of the roads in the area. The yellow line represents continued directions from the Google Maps ending point to the outline of your property.

Line 4