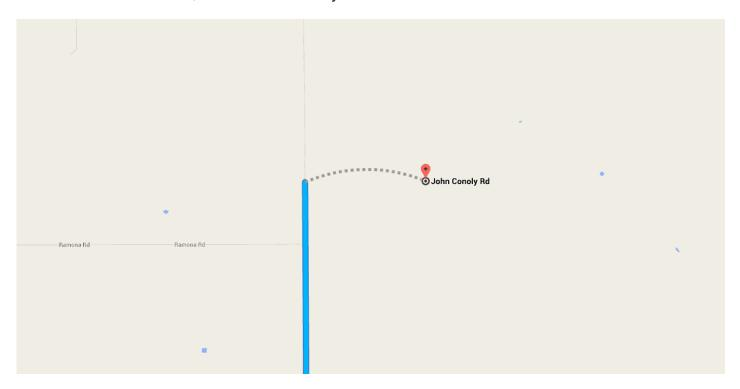


Directions from El Paso, TX to John Conoly Rd



o El Paso, TX

Antonio

Take I-10 E to Evergreen Rd in Culberson County. Take exit 153 from I-10 E

1. Head southwest on US-54 W

0.7 mi
2. Take the Texas Loop 375 E exit on the left

0.5 mi
3. Merge onto TX-375 Loop E

0.7 mi
4. Keep right at the fork to stay on TX-375

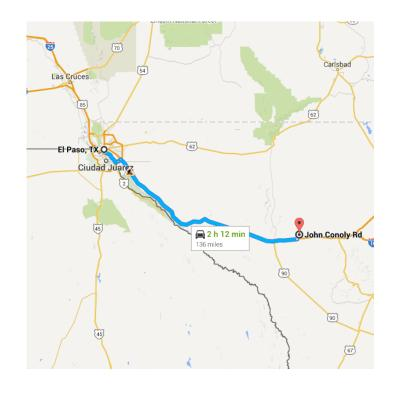
Loop E

10.7 mi
5. Take the exit toward TX-76/N Loop Rd

0.2 mi
6. Merge onto N Americas Ave

1.3 mi
7. Take exit 44C toward I-10 E/Van Horn/San

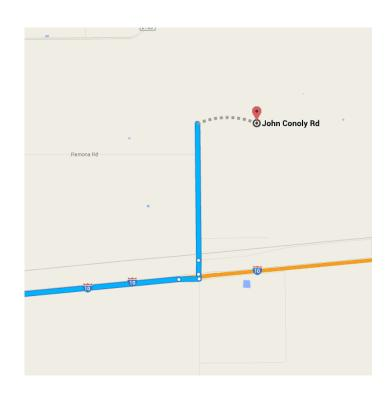
0.2 mi



*	8.	Merge onto Gateway Blvd E	. 0.2 mi
*	9.	Slight left to merge onto I-10 E	119 mi
r	10.	Take exit 153 toward Michigan Fla	
Dr	ivo to	John Canaly Pd	- 3

Drive to **John Conoly Rd**

		2.7 mi	2.7 mi / 17 min	
Ħ	11.	Turn left onto Evergreen Rd	_ 430 ft	
1	12.	Continue straight A Partial restricted usage road	= 0.2 mi	
1	13.	Continue onto John Conoly Rd A Restricted usage road	- 0.21111	



John Conoly Rd

Texas

These directions are for planning purposes only. You may find that construction projects, traffic, weather, or other events may cause conditions to differ from the map results, and you should plan your route accordingly. You must obey all signs or notices regarding your route.

2.4 mi

Imagery ©2015 Google, Map data ©2015 Google



Continued Directions

At the end of the Google earth directions turn right and continue along the dirt road for 1.04 miles to the NE corner of the property.