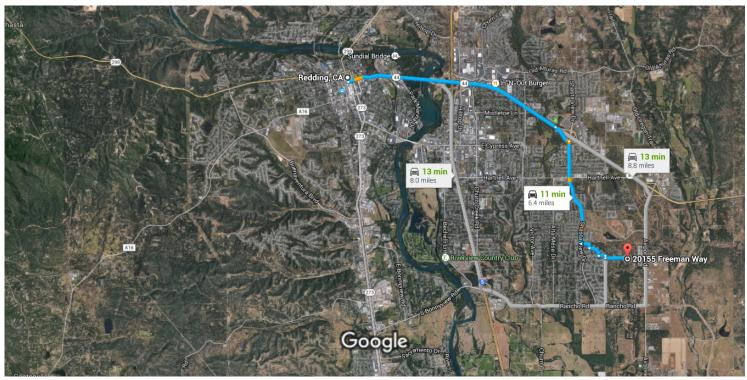
## Google Maps Redding, CA to 20155 Freeman Way, Redding, Drive 6.4 miles, 11 min CA 96002



Imagery ©2015 Google, Map data ©2015 Google 5000 ft

Redding, CA

t

# Take CA-44 E to Shasta View Dr. Take exit 4 from CA-44 E

 5 min (3.8 mi)
Head south on Market St toward Shasta St

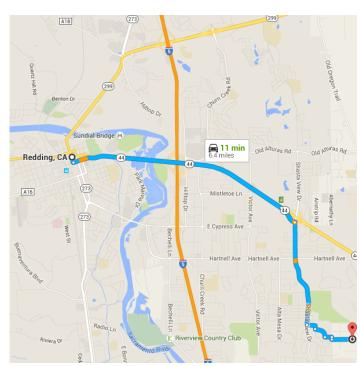
- 443 ft

 1 2. Market St turns left and becomes CA-44 E/Tehama St (signs for I-5)
i) Continue to follow CA-44 E

— 3.4 mi

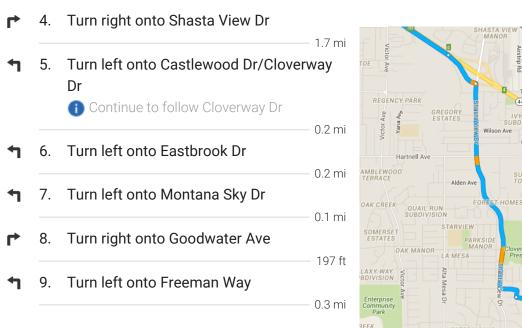
Take exit 4 for Shasta View Drive

– 0.3 mi



#### Continue on Shasta View Dr. Drive to Freeman Way in Junction

6 min (2.5 mi)



#### SPORTS COMPLEX Tarmac Rd 44 IVY HILL SUBDIVISION Hawn Ave Hartnell Ave SUNSET OAKS TOWNHOUSES STILLWAT Noodbury Dr Forest Hills Dr lover Creek Preserve CLOVER CREEK VILLAGE Misty Ln 020155 Freeman Way REEK WESTERN OAKS VICTOR ESTATES HIGHLAND OAKS ALTA MESA RANCHES

### 20155 Freeman Way

Redding, CA 96002

These directions are for planning purposes only. You may find that construction projects, traffic, weather, or other events may cause conditions to differ from the map results, and you should plan your route accordingly. You must obey all signs or notices regarding your route.

