National Forest Black Rock Desert - High 80 Evanston Ogden Rock Canyon Emigrant.. Winnemucca 80 Elko West Salt Lake City Battle Wendover Carlin Ashley 80 Park City Mountain 80 National Fo Sandy Provo, UT O NEVADA Price Reno 80 Ely A h 17 min 264 miles n<mark>elian</mark> Bay A 3 h 40 min 253 miles South Lake Humboldt-Toiyabe National Forest Tahoe tanislaus ional Forest Yosemite National Park 3425-3513 N 6900 W Grand Mammoth Staircase-Escalante Lakes National Hurricane Springdale Monument Mexican Hate St George Google Pac Fresno Kayenta Death Valley National Park IFORNIA Grand Canyon - Parashant Las Vegas National Map data ©2015 Google 50 mi 🛯

Google Maps Provo, UT to 3425-3513 N 6900 W, Beryl, UT 84714

Drive 253 miles, 3 h 40 min

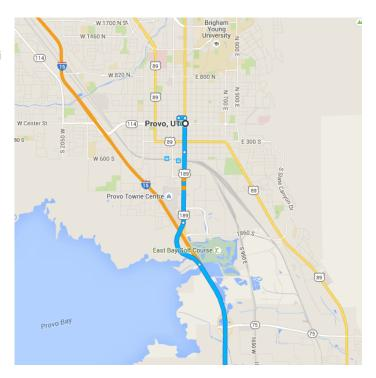
Provo, UT

Get on I-15 S from N University Ave

		7 min (2.8	——————————————————————————————————————	
1	1.	Head west on E Center St toward N University Ave		
L,	2.	Turn right at the 2nd cross street on 100 W	- 0.1 mi to	
			- 476 ft	
₽	3.	Turn right onto W 100 N		
			- 499 ft	
	4.	Turn right onto N University Ave		
			- 0.5 mi	
1	5.	Keep left to continue on S University	Ave	
			- 1.1 mi	

6. Use the right 2 lanes to merge onto I-15 S via the ramp to Las Vegas

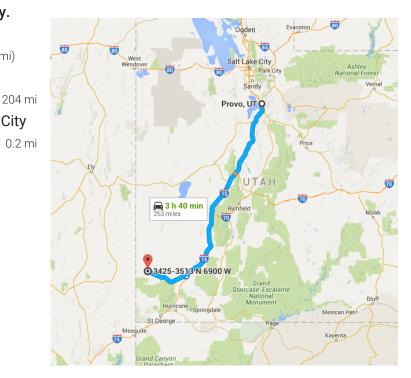
- 0.9 mi

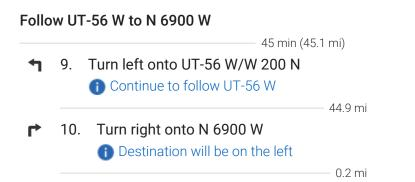


Follow I-15 S to UT-56 W/W 200 N in Cedar City. Take exit 59 from I-15 S

2 h 43 min (205 mi) **7. Merge onto I-15 S**

 8. Take exit 59 for UT-56 toward Cedar City 0.2 mi







3425-3513 N 6900 W

Beryl, UT 84714

