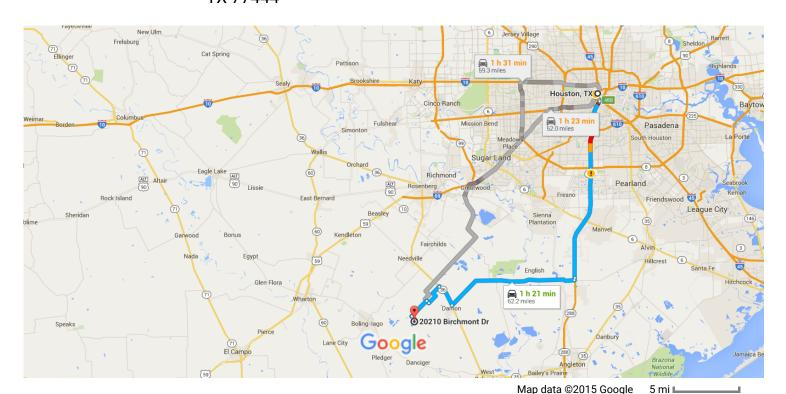


Houston, TX to 20210 Birchmont Dr, Guy, Drive 62.2 miles, 1 h 21 min TX 77444

Theater Cente

JPMorgan Ch

OHouston, TX



Houston, TX

from TX-288 S

Get o	on I-	45 from Capitol St		8	ado.
<u>†</u>	1.	4 min (0.9 Head northeast on Bagby St toward	,	Kane St	St. Joseph tholic Church
		Walker St	0.1		State St - Ave
4	2.	Turn left onto Capitol St	— 0.1 mi	nyer St Memorial Dr Fonde Recreation Center	*
1	3.	Capitol St turns slightly left and bed N Memorial Way	— 0.2 mi comes	Eleanor insley Park	The Hobbs the Perfo
_		Turn left ente Heusten Ave (signe f	364 ft	The state of the s	
Ч	4.	Turn left onto Houston Ave (signs f S)	01 1-45	Crosby St	Dallas S ₁
*	5.	Use the right lane to take the I-45 S	- 272 ft ramp	W Dallas St	W Dallag
			— 0.4 mi	Arthur St Buckner St	Hyatt Regen

Andrews St Follow TX-288 S to FM 1462 W in Brazoria County. Take the Farm to Market Rd 1462 exit

1 6. Merge onto I-45

- 1.2 mi

7. Use the right 2 lanes to take exit 46B for US 59 S toward Texas 288 S/Lake Jackson/Freeport/Victoria

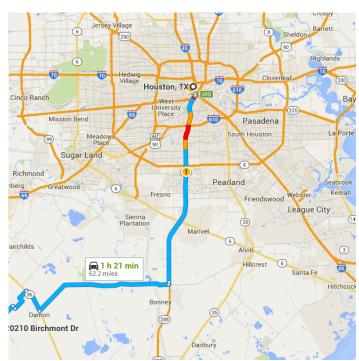
0.3 mi

1 8. Continue onto TX-288 S

27.6 mi

9. Take the Farm to Market Rd 1462 exit toward Rosharon

0.4 mi



→ 10. Turn right onto FM 1462 W (signs for Rosharon)

- 21 min (20.2 mi)

→ 11. Turn right onto TX-36 N

- 3 min (3.5 mi)

Continue on Barek Rd. Take Armstrong Rd to Birchmont Dr in Brazoria County

15 min (8.3 mi)

12. Turn left onto Barek Rd

- 3.5 mi

→ 13. Turn right onto Baker Rd/Barek Rd

- 0.5 mi

14. Turn left onto Armstrong Rd/Baker Rd

1 Continue to follow Armstrong Rd

3.2 mi

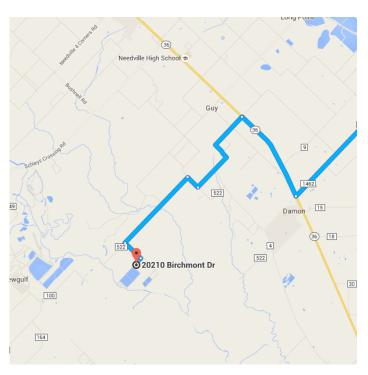
🕇 15. Turn left onto Lake Allen Rd

A Partial restricted usage road

0.8 mi

16. Turn right at the 1st cross street onto Twin Lakes Dr

0.3 mi





Destination will be on the right

_____ 194 ft

20210 Birchmont Dr

Guy, TX 77444

These directions are for planning purposes only. You may find that construction projects, traffic, weather, or other events may cause conditions to differ from the map results, and you should plan your route accordingly. You must obey all signs or notices regarding your route.